





ECOWAS MULTINATIONAL MARITIME COORDINATION

CENTRE

(MMCC ZONE F)

WEEKLY MARITIME SECURITY AND SAFETY REPORT



05 MARCH – 11 MARCH 2021

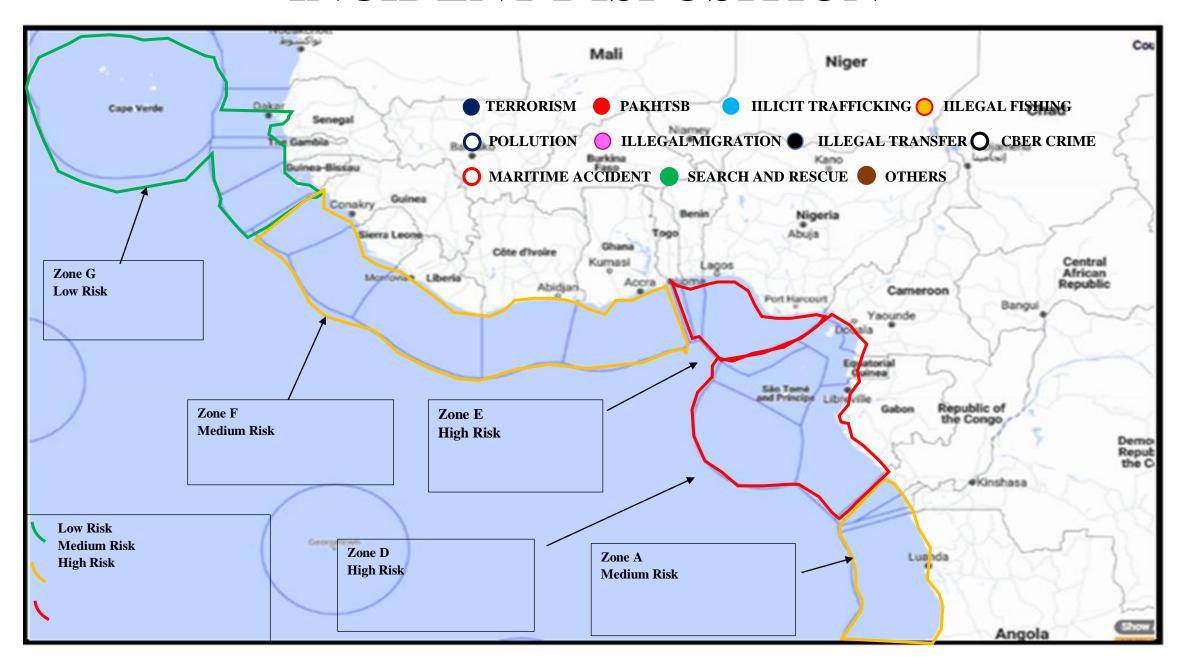
OVERVIEW

- The general maritime safety and security situation in Maritime Zone F and the Gulf of Guinea (GoG) remained safe and secure.
- Maritime Zone D recorded one incident.
- Update information on the fishing vessel LIAN PENG YU 809.
- See details of incidents for more information

INCIDENT RECORD

Category	Type of Incidents	No of Incident in Zones				
-		A	D	E	F	G
TERRORISM	Terrorism					
	Hijacking					
	Kidnapping					
PIRACY/ ARMED	Armed Robbery					
ROBBERY/KIDNAPPING/HIJACKING/FIRING UPON/THEFT/SUSPICIOUS APPROACH/BOARDING (PAKHFTSB)	Firing Upon					
	Robbery/Attempt Robbery					
	Attempt Boarding					
	Boarding					
	Theft		1			
	Suspicious Approach					
ILLICIT TRAFIC I.U.U FISHING	Human					
	Drug					
	Weapons/Ammunitions					
	Smuggling					
	Industrial Fishing					
	Craft Fishing					
POLLUTION						
ILLICIT MIGRATION ILLEGAL TRANSFER	Organized Migration					
	Stowaways					
	Illegal Bunkering					
	Oil Robbery					
CYBER CRIMINALITY						
MARITIME ACCIDENT	Shipwreck					
	Collision					
	Sinking					
	Damage					
SEARCH AND RESCUE	Men Overboard					
	Assistance And Towing					
	Sanitary Evacuation		+			
	Capsized		+			
OTHERS	Сирыгой		+			
OTTLENO					1	1

INCIDENT DISPOSITION



DETAILS OF INCIDENT

Theft – Douala anchorage Cameroon

The Luxembourg flag offshore supply vessel BOURBON LIBERTY 212 was attacked in position 004°00'N 009°37'E at the Douala anchorage, Cameroon, at an unknown time on 06 March 2021.

The report indicated that, an unknown number of perpetrators boarded the vessel while at anchor in front of the Wouri base and stole firefighting equipment. The vessel and crew were reported safe.

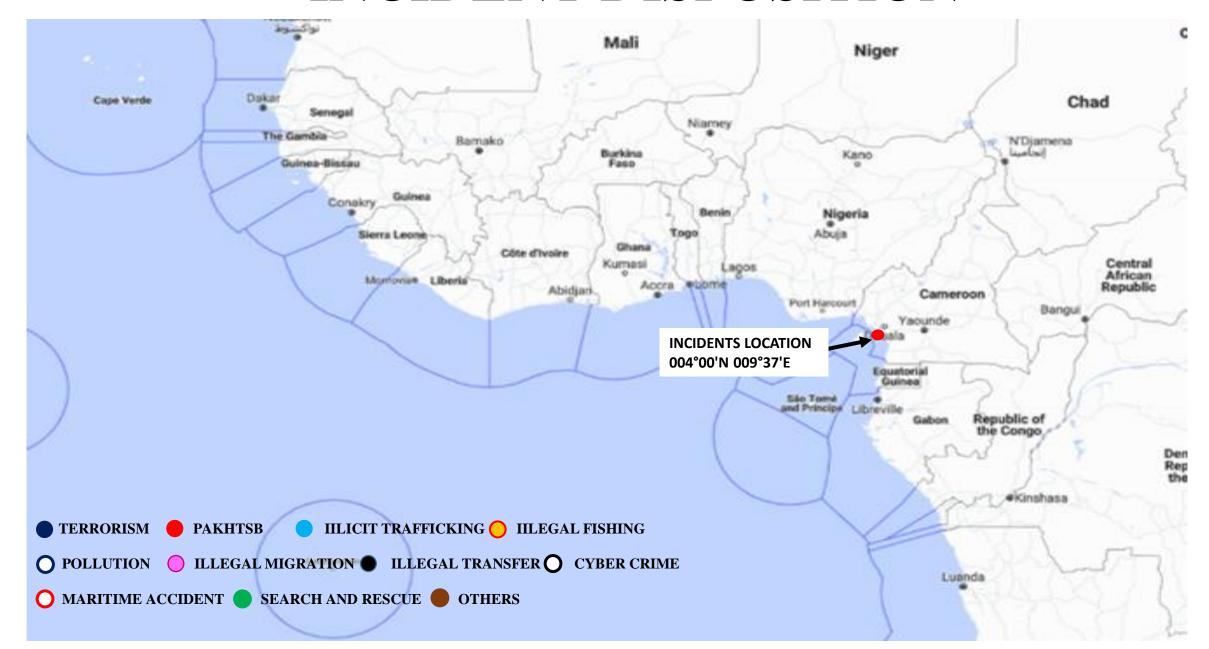
DETAILS OF INCIDENT

Update on fishing vessel LIAN PENG YU 809.

Recall the Gabonese flag fishing vessel LIAN PENG YU 809 was hijacked in position 00°51'S 007°20'E about 71NM SE of Sao Tome and Principe at about 2300 UTC on 7 February 2021 for about 5 days and used as a mother ship to attack other vessels. The perpetrators finally kidnapped 10 crew members and disembarked the vessel on 12 February 2021.

Information received indicate that, the 10 crew members of LIAN PENG YU 809 were released on 06 March 21. All the crew members are reported to be safe and in good health.

INCIDENT DISPOSITION



GENERAL COMMENTS

• Port authorities and law enforcement agencies are encouraged to intensify security patrols at ports and anchorages especially during the night.

• Vessels at berth or anchor are advised to maintain vigilant lookout and rotate watch keepers regularly especially during the night hours.

• All vessels transiting the GoG are advised to maintain vigilant anti piracy watch and report any suspicious movements to the necessary authorities promptly.

FORCAST FOR THE COMING WEEK AND ADVISORIES

FORECAST

- General Maritime Security Situation in the Maritime Zone F is expected to remain relatively safe. However the possibility of petty theft and armed robberies within ports and anchorages in maritime Zone F remains likely.
- Maritime Zone E and D are expected to be relatively safe. Kidnappings, Firing Upon and Armed Robberies are likely at anchorages and at sea.
- Maritime Zone A and G are expected to remain incident free.

ADVISORIES

- Merchant vessels sailing about 50 nm from the coast are likely to encounter artisanal and trawling fishing by night vessels.
- Vessels sailing in the proximity of the Jubilee Oil Fields are to remain at least 8 nm from the oil platforms to avoid being confronted /challenged by security escort vessel within the area. Mariners are cautioned to be on the alert at all times and report any suspicious activity to MMCC Zone F for immediate assistance.
- Ships at anchorages and ports are to maintain sufficient duty watch especially from 2200 hours 0400 hours and ships at anchorages to be extra vigilant.

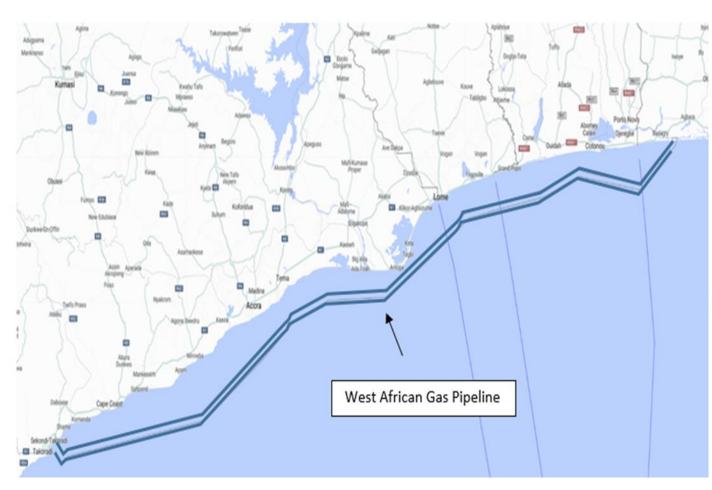
NOTICES

Oil Fields

• All vessels transiting close to the oilfields are to observe the promulgated maritime safety and security zones around the oil fields.

West African Gas Pipeline

- The West African Gas pipeline extends from Takoradi in Ghana to Nigeria. The pipeline since its installation has experienced periodic breakages due to fishing and anchoring activities on the pipeline.
- The position of the pipeline is shown on maritime charts.
- All vessels transiting the coastal areas between Ghana and Nigeria are to avoid anchoring and fishing within the pipeline protective zone.



MARITIME INFORMATION OF INTEREST

• Egyptian port authorities turn away bulk carrier NIKOLAOS GS destined for port Alexandria due to several crew members testing positive for COVID 19.

https://www.fleetmon.com

METEOROLOGICAL FORECAST

16-Day Marine Weather Forecast What's new?

Thursday 3/11

Morning 📂

Light SW winds with a slight chop. Small mid period waves.

Winds: SW 9 to 13 knots.

Seas: SSW 3 feet at 10 seconds.

Afternoon >

Breezy SSW winds with moderate choppy seas. Small short period waves.

Winds: SSW 12 to 16 knots.

Seas: SSW 3 feet at 9 seconds.

Friday 3/12

Morning 📂

Light SW winds with a slight chop. Small mid period waves.

Winds: SW 7 to 9 knots.

Seas: SSW 3 feet at 12 seconds.

Afternoon >

Light SW winds with a slight chop.

Small mid period waves.

Winds: SW 7 to 10 knots.

Seas: SSW 4 feet at 12 seconds.



CONTACT DETAILS NATIONAL AND ZONAL CENTERS

ZONE E	TELEPHONE	EMAIL	
MMCC COTONOU	+ 229 61040475	Zonee.mmcc@gmail.com	
MOC LAGOS	+ 234 07056893142	wncrmac01@gmail.com	
RMRCC LAGOS	+ 234 7000700010	Rmrcc.nigeria@yahoo.fr	
MOC COTONOU	+ 229 21317543	forces.navales@yahoo.com	
MOC LOME	+ 228 22237083	base.marine@yahoo.com	
ZONE F	TELEPHONE	EMAIL	
MMCC ZONE F (ACCRA)	+ 233 547976523	zonefmmcc@gmail.com	
MOC (TEMA)/NHQ MOC	+233299101118/+233299010951	encmoc@gmail.com / GNHQMOC@gmail.com	
MOC (TAKORADI)	+233299101066	wncmoc@gmail.com	
MOC ABIDJAN	+ 225 23454326	MOC.abidjanCl@gmail.com	
MOC ABIDJAN	+225 21000643	abidjan.mrcc@gmail.com / alertes@mrcc-abidjan.net	
MOC SANPEDRO	+233 302777991	moc.marinesp.ci@gmail.com	
MOC MONROVIA	+ 231 776129865	mahawajuana@gmail.com	
MOC FREETOWN	+ 232 78194359	jocopsintel@gmail.com	
MOC CONAKRY	+224621222297	compremargui@gmail.com	
ZONE G	TELEPHONE	EMAIL	
MMCC CAPE VERDE	+ 238 9851567	CCCosmar@gmail.com	
MOC DAKAR	+ 221 338265001	marinenat@orange.sn	
MOC BANJUL	+ 220 7708818	gamnavy@rocketmail.com	

DEFINITION OF TERMS

PIRACY

- (A) Any illegal acts of Violence or Detention, or any act of Depredation, committed for private ends by the crew or the passengers of a private ship or a private aircraft, and directed: (i) on the High Seas, against another Ship or Aircraft, or against persons or property on board such ship or aircraft. (ii) against a ship, aircraft, persons or property in a place outside the jurisdiction of any State.
- (B) Any act of voluntary participation in the operation of a ship or of an aircraft with knowledge of facts making it a pirate ship or aircraft.
- (C) Any act of inciting or of intentionally facilitating an act described in subparagraph (a) or (b).

ARMED ROBBERY AT SEA

Any unlawful act of Violence or Detention, or any act of Depredation or Threat other than an act of Piracy, directed against a Ship or against Persons or Property onboard such Ships, within a States jurisdiction over such offences.

- **HIJACK**: Vessels taken by attacker, no longer under the control of the master.
- **FIRED UPON/ATTACK**: Use of weapon by assailants at vessel or boarding with intent to take control of the vessel.
- **BOARDING**: Unauthorized boarding of a vessel by persons not part of its complement without taken control of the vessel.
- **ROBBERY**: Theft realize in territorial waters with threat or violence to crew.
- **THEFT**: Theft realize in territorial waters with no violence.

• ILLEGAL UNREPORTED UNREGULATED FISHING.

Illegal fishing conducted by national or foreign vessels in contravention of laws and regulations. Fishing conducted by vessels flying the flag of States that are parties to a regional fisheries management organization but operate in contravention of the conservation and management measures. Fishing in violation of national laws or international obligations. Fishing activities which have not been reported, or have been misreported. Fishing in the area of application of a regional fisheries management organization that are conducted by vessels without nationality. Fishing in areas or for fish stocks in relation to which there are no applicable conservation or management measures.

MARITIME MIGRATION.

STOWAWAY: A person who hides on a ship, aircraft, or other vehicle 2. Someone who hides on a ship or aircraft to travel without having to pay.

• ILLICIT TRADE.

ILLEGAL BUNKERING: Bunkering is a term used to describe the process of filling a ship with oil (or coal). Illegal oil bunkering is a euphemism for theft.

• OTHER MARITIME INCIDENCES.

SUSPICIOUS APPROACH: All other unexplained activity in close proximity of an unknown vessel.

SIGHTING AND IRREGULAR ACTIVITY: All suspicious information with no proof of intent to board the vessel.



CONTACT DETAILS MMCC ZONE F

ECOWAS MULTINATIONAL MARITIME COORDINATION CENTRE (MMCC ZONE F) Christianborg Castle, Osu Accra, Ghana

Email: zonefmmcc@gmail.com / zonefmoc@gmail.com

Website: www.mmcczonef.com

Telephone: +233246476924 / +2330302736817 / +2330302736804 / +2330302736806

Satellite Phone: +870778617068

Radio: HF 8657 KHZ

Radio: VHF CH 16